Can Totnes and District Feed Itself? Exploring the practicalities of food relocalisation.





Working Paper Version 1.0.

Rob Hopkins, Mark Thurstain-Goodwin and Simon Fairlie.

This paper has been produced by Transition Town Totnes (www.totnes.transitionnetwork.org) and Transition Network (www.transitionnetwork.org), with funding from Landshare (www.landshare.org), research and GIS input from Geofutures (www.geofutures.com) and advice from Simon Fairlie and Martin Crawford.

Contents

1.	Introduction	1
2.	An Opening Caveat	2
3.	Why Food and Farming Needs a Plan B	2
4.	"No Man is an Island": the concept of 'food footprints'	
5.	Defining Totnes and District	5
6.	The Land, and How it is Currently Used	7
7.	"Can Britain Feed Itself" and the "Livestock Permaculture" Model	9
8.	Weaving in the Foodzones	
9.	So, Could Totnes and District Feed Itself?	
10.	Maintaining fertility	
11.	Other questions and challenges	
12.	Getting from Here to There: the nuts and bolts of the Transition	
Con	nclusions	

1. Introduction

Interest in local food has grown steadily in recent years, with people seeing not just its nutritional and taste benefits, but also its political role, alongside its ability to strengthen local economies. Increasingly, movements such as the Transition Network¹ are seeing, in the light of climate change and resource depletion, that the role of local food is no longer an optional extra, but a key necessity in a resource-constrained future. In the wider context of economic localisation, economist David Fleming writes, "...localisation stands, at best, at the limits of practical possibility, but it has the decisive argument in its favour that there will be no alternative" (Fleming 2006). This paper explores the degree of relocalisation in the food sector that might be possible, through an drawing together of the concepts of 'foodzones' and 'foodsheds', as well as Simon Fairlie's work on 'Can Britain Feed Itself?' It utilises GIS (Geographical Information Science) technology and a range of datasets to look at Totnes and District in Devon, England, to assess the degree to which the area could achieve a significant degree of self reliance for food and other essentials. Totnes and District is chosen for this paper as it is home to Transition Town Totnes, the first such project in the UK, and this paper is part of a larger project into food relocalisation that they are undertaking.

The research and findings presented here are very much work-in-progress, and raise many areas for further research. Many of the key datasets that a thorough version of this work would need are not in the public domain and are prohibitively expensive to access, some of the data around land use is out of date, and many of the statistics have to be inferred from an overlapping of several sets. However, in spite of its limitations and imperfections, the findings of this paper are fascinating, with far-reaching implications for other settlements and for the UK as a whole. The conclusions identify the need for a rethink of how agriculture is practiced, as well as the urgent need for research into new models of food production. Also identified is the need for national version of this research, a larger project, but in the light of the fast moving issues of peak oil, climate change and the economic difficulties facing the UK, a profoundly urgent one.

¹ www.transitionnetwork.org

2. An Opening Caveat

Beginning to ask the question of whether anywhere "can feed itself" is like opening a set of Russian dolls. At which scale does one start? Can a village feed itself? A town? A city? Can Europe feed itself? Indeed, can the world? This is surely one of the key questions of our time, but where to begin? The research and contemplations presented in this paper start at the level of a small area of Devon, but by doing so, the intention is to explore the challenges and opportunities of doing the same on a national scale, a project Transition Network is planning to develop in partnership with a range of other organisations. Also, this paper just looks at food and fuel. Clearly though, there is also a need for research on whether Britain can power itself, clothe, medicate, house and furnish itself. This is a huge area of potential research but it is hoped that this paper initiates a long-overdue debate on these vital questions.

3. Why Food and Farming Needs a Plan B

It is increasingly clear that we are moving from a time in history where our degree of economic success and sense of personal prowess are directly linked to our degree of oil consumption, to one where our degree of oil dependency equates to our degree of vulnerability. This is felt nowhere more keenly than in agriculture. In the US, the food system has been estimated to require 10 calories of fossil fuel for every 1 calorie that lands up on our plates (Giampietro and Pimentel 1994). The UK can no longer rely on the assumption that cheap fossil fuels will continue to be available into the indefinite future.

The global economy is entering a world where, as a report commissioned by the US Department of Energy predicted in 2005, "liquid fuel prices and price volatility will increase dramatically", and the high prices of July 2008 (over \$147 a barrel²) are predicted by many to be just the first of many such surges, attributed by some as being one of the principal causes of the current economic downturn (Rubin 2009). Christophe de Margerie, CEO of Total, stated recently that the economic downturn means that world oil production will be unable to exceed 89 million barrels a day (Hoyos 2009), and a growing number of observers argue that July 2008's price spike coincided with the the peak in world oil production (Oil Drum 2009).

Francisco Blanch of Merrill Lynch was recently reported as saying that oil companies must find another Saudi Arabia every two years just to maintain current production levels. Referring to the July 2008 price spike, he recently said "the commodity supercycle is not over, just resting" (The Economist 2009: 76). It is clear that the next 10-15 years will see increasing price volatility, and possible interruptions to supplies of the liquid fuels that make our current economic model viable. Being oil dependent is already becoming a high risk strategy, for individuals, businesses and whole economies.

Climate change is the second issue that underpins this paper. The government has set a target of reducing emissions by 80% by 2050, based on the assumption that the aim is to stay below 450ppm. Recent research by the Tyndall Centre for Climate Change Research (Anderson and Bows 2009) argues that 450ppm actually has a 50% risk of runaway climate change, and is deeply inadequate as a target³. They argue that shifting the focus to cumulative emissions, leads to a shift from thinking of "long term gradual reduction to urgent and radical reduction" (ibid). What is needed, they argue, is the total decarbonisation of the economy by 2035-2045, which raises huge questions for the present-day food system. This was reflected in a 2008 Cabinet Office paper, which stated "existing patterns of food production are not fit for a low-carbon, more resource constrained-future" (Cabinet Office 2008). The task this paper sets itself the task of exploring what a pattern of food production that *is* fit for that future might look like, taking Totnes and District as a microcosm for that debate.

Based on the need to address these two issues, we might set out the following qualities of any system capable of feeding Totnes and District in the future;

² Seeley, T. (2008) *U.S. Regulator `Closely Monitoring' Nymex Oil Prices (Update1*). Bloomberg.com. Oil touched a record \$147.27 a barrel on July 11 2008.

³ An argument also made in more depth in Public Interest Research Centre. (2008) *Climate Safety: in case of emergenc .* www.climatesafety.org

- fully contributing to the 80% or higher cut in carbon emissions by 2050
- resilient: resilience (see further below) being the ability at all levels to withstand shock, must be key, embodied in the ability of the settlement in question, and its food supply system, to adapt rapidly to rising energy costs and climate change. UK Climate Projections 2009 estimate that by 2050, the climate for the South West in 2050 will be 2-3° C warmer than present, with around 30% less summer rainfall⁴).
- delivering improved access to nutritious and affordable food⁵
- delivering far more diversity than at present, in terms of species, ecosystems, produce, occupations, etc.
- providing a significantly greater source of employment than at present
- enabling agriculture becoming a net carbon sink, rather than the net emitter it has become
- being lower carbon in terms of transportation, at all stages in the growing, processing and delivering of foodstuffs
- providing a much-reduced dependence on fossil fuel-based fertilisers and pesticides and other agrochemicals
- maximising the contribution of food produced from back gardens, allotments and other more 'urban' food sources, collectively referred to as 'urban agriculture'⁶.

In essence, it is argued that the need to build a resilient food system goes far deeper than the UK Government's interpretation of the concept of resilience. This interprets resilience as referring to the need to broaden the base from which food is sourced, rather than a focus on increased production of local food for local markets (Cabinet Office 2008) and which also sees resilience in the context of emergency preparedness, stating that resilience is about reducing "the risk from emergencies so that people can go about their business freely and with confidence" (Cabinet Office 2009). This paper argues that increased resilience is a potentially positive process, rebuilding food security, stronger communities, healthier food and more skilled and active communities. In the context of peak oil and climate change, the Government definitions of resilience could perhaps be seen as being about resisting change, whereas this paper argues that we need to fully accept that change is inevitable, and in order to develop a strategy to manage that change.

Increasingly, the concept of local food, and of the 'foodshed' (Kloppenburg et al. 2006, Hedden 2009, Peters et al. 2008), or the 'urban foodshed' (Getz 1991), is helping us to conceptualise a local food economy, focusing on the need to rebuild around our settlements the food systems which supply the bulk of their needs, designed to function beyond the availability of cheap liquid fuels. Peters et al. (2008) define a foodshed as "the geographical area from which a population derives its food supply", while for Kloppenburg et al. (1996) it is "a more locally reliant, alternative food system that reduces the negative social and environmental impacts of agriculture". It is this foodshed concept, along with that of the 'foodzone' (see below), and how they could be applied to assessing the potential food resilience of Totnes and District, using GIS mapping to estimate that underpin the rest of this paper.

4. "No Man is an Island": the concept of 'food footprints'

Clearly, one cannot look at Totnes and District in isolation. While this paper suggests a rebuilding of food resilience, and of a local food economy primarily built around meeting local needs and thereby living more within its energy budget, it is not suggesting an isolationist approach, or of somehow intentionally choosing to deny ourselves a certain amount of imports while they are available. Rather, it is about building resilience, the ability of the area to withstand shocks from the outside. A recent paper by DEMOS, 'Resilient Nation', defined

⁴ www.ukclimateprojections.defra.gov.uk/content/view/1334/543/index.html

⁵ The concept of 'food deserts' is explored in, for example, Cummins, J. & Macintyre,S. (2002) "Food deserts": evidence and assumption in health policy making. BMJ 2002;325:436-438 (24 August).

⁶ See, for example, Drescher et al. 2000. *Urban Food Security: Urban agriculture, a response to crisis*? UA Magazine (2000) and Vijoen, Andre, et al. (2005), *Continuous Productive Urban Landscapes*. Architectural Press, Burlington MA

resilience as "the capacity of an individual, community or system to adapt in order to sustain an acceptable level of function, structure, and identity" (DEMOS 2009: 18).

What is explored in this paper is the hypothesis that living within the food footprints set out below, were it to prove possible, need not mean a marked impoverishment of our current quality of life, a hairshirt lifestyle set in an apocalyptic worst-case scenario. Rather, what is presented here explores the potential for a new food culture, one that becomes more rooted in healthy, fresh food, with a wide variety of local livelihoods offering meaningful and productive work, with rich soils, abundant wildlife, a resurgence of skills and craft, and a renewed interest in healthy eating⁷. It would result in a more populated countryside being home to a range of businesses and a greater range of land use types, and an urban landscape fully integrating food production and intensive market gardening. It is not about "going back" to some dimly imagined rural idyll, rather it is about going forward into the future in such a way as to be able to thrive and flourish in uncertain and volatile times, and to live within realistic energy constraints.

One of the most fascinating places to start this exploration of the degree to which Totnes and District could build a more self-reliant food economy is to look at its geographical context, and how the food footprints of neighbouring larger settlements overlap with that of the area. The term 'food footprint' refers to the amount of land in total that it would take to meet the basic food needs of a given settlement. The food footprint of Totnes town itself (that is, the amount of land required to feed its population if it were to be entirely self sufficient) covers an area of 19.4 square kilometres⁸. This might lead one to think that given that it sits in a mostly rural landscape, building a relatively self-reliant food system is easily achievable. Figure 1 soon dispels this idea by showing composite food footprints for all settlements in the South West with estimated populations of over 800 people. It is based on the assumptions that all back garden space is utilised for food production and that the diet is Fairlie's Livestock Permaculture model (see Figure 7).



Figure 1: Food Footprints of settlements in the South West with a population of over 800, note location of Totnes and Dartington (Geofutures 2009. www.geofutures.com/2009/07/food-fooprints-re-localising-uk-food-supply/)

⁷ This concept is set out at more length in Hopkins, R. (2008) *The Transition Handbook: from oil dependency to local resilience.* Green Books.

⁸ For more information on the methodology for calculating food footprints, please go to:www.geofutures.com/2009/07/food-fooprints-re-localising-uk-food-supply/

When one looks at the food footprint of Torquay and Paignton to the east of Totnes and District, it passes beyond Totnes heading west, passing into the footprint of Plymouth, which extends nearly as far as Totnes from the opposite direction. The area we are looking at in this paper is intersected and overlapped by these two other much larger population centres. The most sobering footprint is that of Greater London (not shown in Figure 1), which extends almost as far west as Bristol, and as far north as Birmingham. Feeding the UK's cities will be a huge challenge, and raises many questions, including what degree of re-ruralisation will be required.

5. Defining Totnes and District

Totnes is a town in the South Hams in Devon with an urban population of around 8,416⁹, while Totnes and District (that is, Totnes and its surrounding 15 parishes, Figure 2) is a largely notional concept, developed by the Market and Coastal Towns Initiative (MCTI), with a total population of 23,914 (15,498 excluding Totnes town) (Devon Primary Care Trust (PCT) 2008). Although its southern boundaries reflect traditional and geographical relationships based on Totnes' history as a market town, its northern border is a politically generated boundary, forming the north-eastern boundary of South Hams district. The total land area is almost 24,000 ha., which, when roads, buildings, water and so on are taken out, translates into around 22,000ha of land (DCLG 2005).

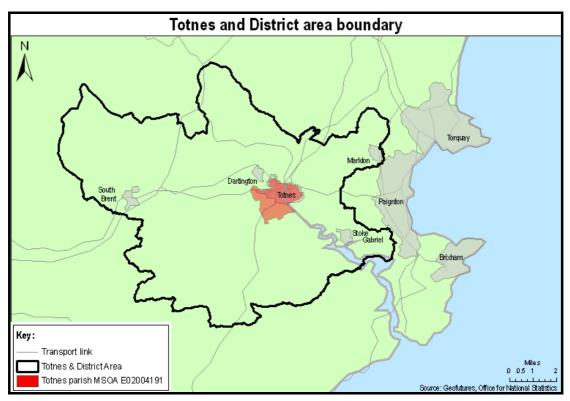


Figure 2: The boundary of the area of Totnes and District

One last challenge that a more localised food system will need to address is that of who will do the farming. It has been estimated that a post-oil agricultural community will need to employ something like 20% of its population in food production¹⁰. According to the 2001 Census, in Totnes and District 5.54% of people in the area work in food, forestry and fishing (although an exact figure as how many work in agriculture is unavailable) (ONS 2001). This clearly differs between the urban and the rural populations. 2.4% of Totnes work in food, forestry and fishing, while 7.33% of the rest of Totnes and District do (ibid). The other challenge is the area's age profile. Farming requires fit and able-bodied people, but Totnes and District has a more aged population than most other parts of the region, as the graph below (Figure 3) highlights;

⁹ This paper defines Totnes as being the area defined in the Census as MSOA E02004191 or 'South Hams 003' ¹⁰ Heinberg, R. (2007) *The Essential Relocalisation of Food Production*. In "One Planet Agriculture: the Case for Action". Edited by Rob Hopkins and Patrick Holden. Soil Association. Retrieved from www.transitionculture.org/wp-content/uploads/2007/thecaseforaction.pdf

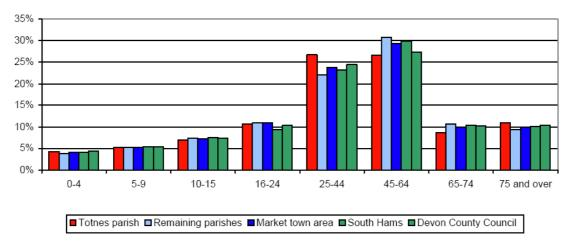


Figure 3: The population age profile for Totnes and District. Source: based on data from Devon PCT (2008)

In 2008 at the Soil Association conference, Richard Heinberg looked at the increase in the number of people working in agriculture in Cuba before and after their 'Special Period' that lasted throughout the 1990s, when the Soviet Union collapsed and the country lost 80% of its fossil fuels and agrochemicals. The percentage of people working in farming rose from 1% to 20%¹¹. The wider link between the availability of cheap oil and the number of people required in agriculture can be seen, for the US, in Figure 4.

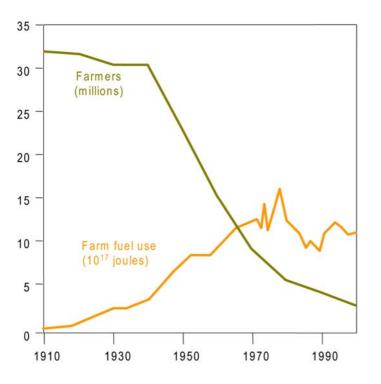


Figure 4: The US farm population and direct fuel consumption, 1910 to 2000. Much the same pattern can be observed for UK agriculture (Miranowski 2004)

For the UK, this would translate into an increase from half a million to 10 million employed in agriculture in some way¹². More people working on the land will in turn necessitate more people living on the land. This

¹¹ Hernandez-Reguant, A. (2009) *Cuba in the Special Period: Culture and Ideology in the 1990s*. Palgrave Macmillan

¹² Also explored in a talk by Heinberg entitled '*The Implication for Peak Oil on Agriculture*', available at www.podcastdirectory.com/podshows/1119264. For a more detailed account, see Wright, J. (2008) Earthscan Books.

implies a process of increased ruralisation, and also raises planning issues in terms of where these people will live.

6. The Land, and How it is Currently Used

In rough general figures, Totnes and District contains around 23,700 ha of land (DCLG 2005). Of that, agricultural land consists of approximately 19,282 ha; woodland and set-aside land covers around 1,273 ha (Defra 2004); buildings, roads, water, paths, railways and 'other' account for about 1,272 ha., and gardens around 329 ha (DCLG 2005). Our starting point in this paper is to look at the quality of the land that is available in the area, which will in turn inform our land use options. Clearly it makes no sense to graze sheep on Grade 1 land, nor to try to grow wheat on Grade 5 land¹³. The land base beneath our feet will inevitably constrain and inform our land use choices. Figure 5 sets out the land use classes for Totnes and District.

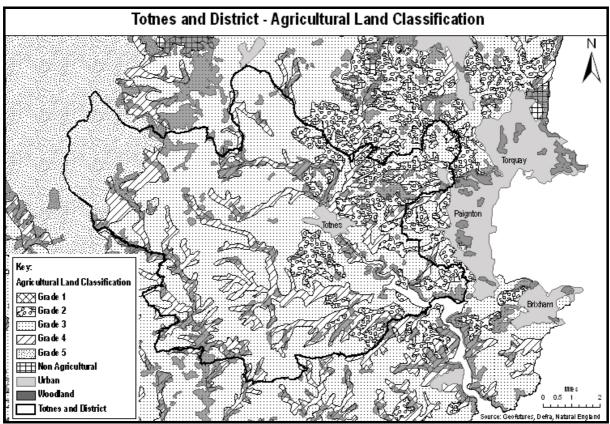


Figure 5: Land use classes across Totnes and District, showing the Totnes and District area boundary (Source: Natural England 2002, 2008)

Having identified these land use classes, the next step is to pin down how land in Totnes and District is currently used. This has proven a difficult task given that the area we are looking at straddles several of

¹³ The Defra Agricultural Land Classification divides farm land into five grades according to climate, site and soil characteristics. These can be summarised as:

Grade 1: excellent quality agricultural land, suitable for a wide range of crops including top fruit, soft fruit, salad crops and winter vegetables

Grade 2: very good quality agricultural land, suitable for all but the most demanding crops, with yields possibly lower and more variable than Grade 1

Subgrade 3a: good quality agricultural land, capable of producing moderate/high yields of a narrower range of arable crops including cereals, grass, rape, potatoes etc

Subgrade 3b: moderate quality, capable of growing moderate yields of cereals or high yields of grazing grass Grade 4: poor quality agricultural land, with severely restricted crop range or yield, mainly suited to grass or occasional forage crops; also includes droughty arable land

Grade 5: very poor quality agricultural land, only usable for permanent pasture or rough grazing. Full definitions and grading methodology can be found at www.defra.gov.uk/farm/environment/land-use

Defra's data areas, but pinning this down is key to our being able to explore the potential productivity of the area. The most recent data available at a suitably granular level is that from 2004. After that point, Defra issued statistics in a more general format, and specific data is harder to come by. As a rough thumbnail sketch, based on the 2004 data, land use in the area is composed as shown in Figure 6;

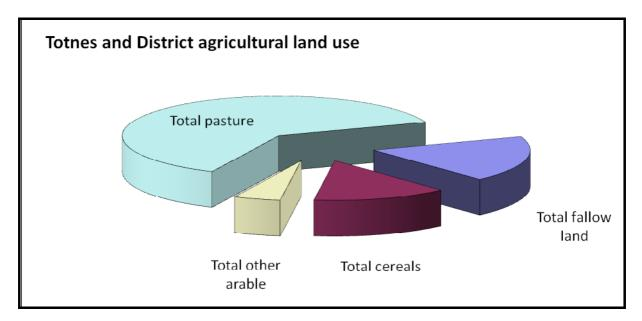


Figure 6: A general indication of land use in Totnes and District in 2004. Source: Defra (2004) June Agricultural Survey data

A more detailed breakdown is as follows;

Total pasture: 12,062 ha	Total other arable: 944 ha	
Permanent grass: 8,911ha	Potatoes: 34ha	
Temporary grass: 2,638 ha	Beans 67ha	
Grazing: 513 ha	Peas 43ha	
	Oilseed rape 149ha	
Total Cereals: 2,669 ha	Linseed 70ha	
Wheat: 869 ha	Turnips 55ha	
Winter Barley: 604 ha	Other stockfeed 70ha	
Spring Barley: 877 ha	Maize: 295ha	
Oats: 189 ha	Other arable: 54ha	
Other cereals: 130 ha	Bare fallow: 9ha	
	Total peas and beans: 1ha	
Fallow land: ¹⁴ 3,607ha	Vegetables (salads): 64ha	
	Orchard fruit: 24ha	
	Bush fruit: 5ha	
	Nurseries: 6ha	

Source: Defra (2004) June Agricultural Survey Data

In terms of the regional enhancing of self-reliance this paper is exploring, it is interesting to note that the 2,669 ha dedicated to cereals production in 2004 would yield, under organic systems, roughly 8,000 tons of wheat annually, enough for around 24,000 people if they ate a diet consisting mostly of wheat, but clearly able to support far more people as part of a more balanced diet.

¹⁴ Fallow land is here referred to as cropland that is not seeded for a season; it may or may not be ploughed. The land may be cultivated or chemically treated for control of weeds and other pests or may be left unaltered. (http://www.infoplease.com/ce6/sci/A0818206.html)

7. "Can Britain Feed Itself" and the "Livestock Permaculture" Model

In his paper in *The Land* magazine (Winter 2007-8), Simon Fairlie asked the question 'Can Britain Feed Itself?' (Fairlie 2007). So far as the authors are aware, this question had not been asked in print since 1975, when Kenneth Mellanby wrote a book of the same name (Mellanby 1975). Fairlie identified and evaluated six possible scenarios by which the nation might attempt to feed itself. He dismissed conventional organic livestock production on the basis that it is too hungry in its demand for land, and the two models that emerge as most viable are 'Livestock Permaculture' and 'Vegan Permaculture'. This paper focuses on 'Livestock Permaculture' because it is felt to be the most socially acceptable of the two. He states some of the key elements;

- feeding livestock upon food wastes and residues
- returning human sewage to productive land
- dispersal of animals on mixed farms and smallholdings, rather than concentration in large farms
- local slaughter and food distribution
- managing animals to ensure optimum recuperation of manure, and
- selecting and managing livestock, especially dairy cows, to be nitrogen providers rather than nitrogen stealers.

He acknowledges that this approach would require more labour, a more even dispersal of agricultural workers around the country, and a more localised economy with some degree of agrarian resettlement. As he puts it, the purpose of this model is;

"... to go another step further and see whether the UK could become more self reliant, not only in food, fodder and fertility, but also in fibre and fuel? Our environmental footprint currently stretches across untold ghost acres across the world; if suddenly we had to shoehorn it into the 22 million hectares of non-urban land we have in this country, how would we cope? Could this be done organically, whilst keeping a reasonable amount of meat in our diet for those who wanted it, and ensuring that a reasonable proportion of the country is reserved for wildlife?"

(Fairlie 2007: 22)

The 'Livestock Permaculture' scenario features the following elements;

- It aims to provide 2,767 calories per person per day
- Meat is produced to meet demand at 1975 levels (around 83 grams of red meat per person per day, for a family of four the equivalent of a traditional Sunday roast, as well as some chicken and fish, totalling around half of present meat consumption), resulting in a reduction in stocking levels, especially for cattle
- Agriculture is more localised, producing as close as possible to the point of consumption
- Production of milk is kept as it is today, but cows are grassfed, rather than eating a grain based diet, and some eggs are also available
- Pigs are fed, as they were traditionally, using human food wastes¹⁵, supplemented by grains
- The model allows for a doubling of woodland cover, mostly for increased firewood production
- Sufficient land is also factored in either for feeding working horses, or for the growing of enough biofuels to power a tractor
- Land is also included to grow 7kg of fibre per person per year for clothing
- Fruit is grown in orchards which can also double as grazing land

Figure 7 shows this model in more detail;

¹⁵ Clearly this would need a change in the current legislation relating to feeding food wastes to livestock.

LIVESTO	OCK PE	RMA	CUL	TUI.	RE 2	200)5	
Including pigs, poultry, textiles, tractor or	Population 60.6 n	nillion. Total a	griculture a Celories in diet		land 22.205		ha. Perm: pøsture	Other kand
horse power and timber		gms/person/day	koal/person/day	million tons/year	tons/ha	1000 ha	1000 ha	1000ha
·····	Cereals for human food	448		9.9				
• 7.5 million hectares	Potatoes	453		10				
• 7.5 million neclares	Sugar Vegetables and fruit	32			7.5		50 (100)	
arable	Hemp and flax	5 kg/year	150	0.303	3			
	Horse or biofuel	, ingriteur		0.202		463		
• 5.9 million hectares	Green Manure					430		
• 5.9 million nectares	Milk (incl butter, cheese)	568	330	12.5	3.7 (3.26 net)	2825	1765	
of pasture	Beef (grass reared)	33	86				1740	
	Cereals for pigs	bacon 36	180	1.2	4.3	279		
• 6 million hectares	Cereals for hens/eggs	(egg/chicken)30	50		4.3			
	Sheep	9	24	0.2	0.084			2372
of woodland	Leather and sheepskin	1.46 kg/vear	24	0.2	0.004			23/2
	Wool	750 kg/ year						
• 2.8 million	Fish	11	11	0.243				
	Timber, firewood				3			6000
spare hectares	wild meat	5	10	0.11	0.031			2821
	LAND USED [total calories]		[2767]			7458	3555	8372
TABLE F	• One hectar	e of arable		ha of pas	ture sup	i	people	

Figure 7: The detailed breakdown of the Livestock Permaculture model (from Fairlie 2007)

On a national scale, this would produce an agricultural system whereby the UK "produces all its food, a substantial proportion of its textiles, and the energy for cultivating its fields on 13.4 million ha., a little over half the entire country" (ibid: 24). This paper explores whether Totnes and District could feed itself, and whether it could do so from its 'foodshed', that is, the land surrounding it, using the assumptions behind the 'Livestock Permaculture' model. It would be very useful, however, to repeat the modelling being undertaken in this paper for Fairlie's other five models as well.

8. Weaving in the Foodzones

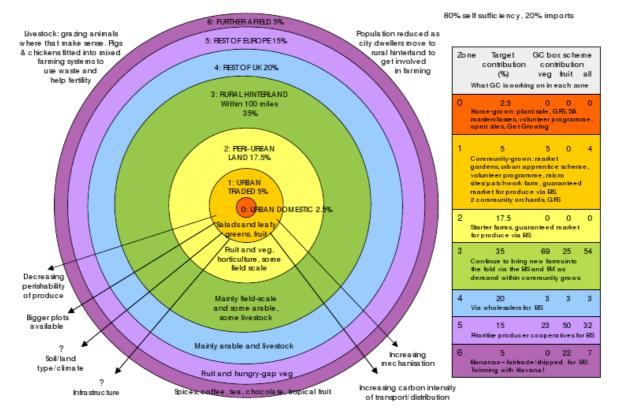
Julie Brown of Growing Communities¹⁶, an urban organic food social enterprise in Hackney, London, has developed a model she called 'foodzones'. It attempts to put figures on the percentages of food that would feed London, and from what distance they might need to travel. It assumes an 80% national self-sufficiency, a more seasonal diet, and factors in domestic and urban food production. The result is the foodzone diagram shown in Figure 8 overleaf. Brown's model offers a fascinating model for how a city might feed itself utilising the principles of the foodshed; that is, giving priority to foods grown as close as possible to the settlement. Although clearly stylised, might it be that settlements could create food systems based, at least loosely, on the stylised 'target' type model shown above?

In this research, the combined food footprints of 5 settlements within Totnes and District (see Figure 9) were calculated for their populations' main requirements, fruit and vegetables, sheep, dairy and arable. Taking the foodzone model above and applying it to the locations of Defra-defined agricultural land types in Totnes' hinterland, the foodshed analysis identifies the land types in closest proximity to the town which are best suited to different production needs.

Figures 9 and 10 break this down into more detail, looking at specific kinds of agricultural production that are possible on the land types available. Perishability and labour intensity are the drivers which give first priority to the required amount of fruit and vegetable production on the Grades 1 and 2 land in the urban area and its periphery. Next priority is Grade 1 and 2 land for arable production of cereals, sugar, hemp, flax, green manures, biofuels and fodder crops.

Figure 8: The Growing Communities Food Zone Diagram. Source: Brown (2009)

¹⁶ www.growingcommunities.org



GROWING COMMUNITIES' FOOD ZONE DIAGRAM: What a sustainable re-localised food system might look like in the future.

Figure 9: The Growing Communities Food Zone Diagram. Source: Brown (2009)

Defra sub-categorises its Grade 3 land into subgrades 3a and 3b, 'good' and 'moderate' quality land; the difference is potentially significant but data distinguishing the two sub-grades are not consistently available nationwide. For this model, Grade 3 and 4 land is all allocated to dairy and beef pasture. Theoretically, food zoning in the Brown model would place this activity further from the settlement, but for Totnes much of this land is in immediate proximity to the town – reflecting the wider region's strong current livestock farming economy. Grade 5 land is best suited to sheep farming, and the nearest suitable location is some distance from Totnes, near South Brent on Dartmoor. Equally, the population here has insufficient land to grow enough grain, and the nearest place for them to grow it is close to Totnes.

This analysis has been subject to a number of data issues. Fine-scale soils data would provide a deeper insight into land suitability than the basic Defra classifications. We also lack access to comprehensive Defra data for productive urban areas or for woodlands, and our calculations use additional datasets from Natural England to identify the latter. In section 8 below we highlight the key issue of insufficient woodlands being available to provide enough wood for fuel; for the purposes of this model, woodland is regarded as an area to maintain biodiversity and offer a source of wild meat as well as providing wood for fuel.

Also, we need to acknowledge that the agricultural land classification is of itself, fairly crude. For example, it is highly likely that there is land closer to Totnes that is well suited for sheep grazing, whereas the model suggests that Dartmoor is the closest location best suited to this type of farming. We plan in future versions of the model to be able to integrate local knowledge more fully, by using more granular datasets and also by enabling local experts to modify land parcel information. However, at this stage, the cruder method we have employed does begin to give us an insight to the food security issues not only at the local level, but just as importantly at the sub-regional, regional and indeed national level.

In section 10 below we touch on a number of additional important future research directions, including the need to understand the potential for mixed farming systems. Currently, this model takes no account of existing land ownership or actual agricultural usage, and it may also be that mixed farming systems such as agroforestry offer greater opportunities to increase overall yields, especially on Grade 3 land.

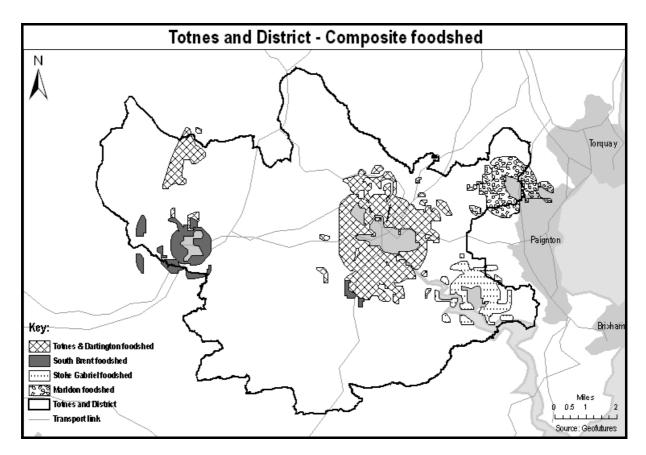


Figure 10: Composite Foodsheds for the four largest settlements in Totnes and District, showing how they do not accord with the 'foodzones' model

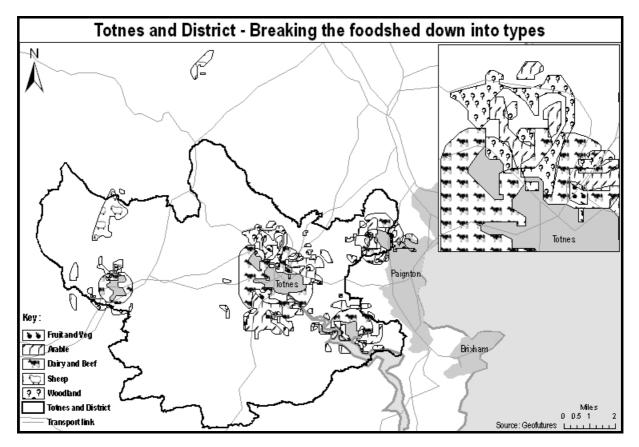


Figure 11: A more detailed look at the foodsheds for the five largest settlements in Totnes and District, broken down into agricultural production types

9. So, Could Totnes and District Feed Itself?

The foodzones we have specified in the previous section are fairly crude, and represent our efforts to calculate the amount of land required to feed Totnes and its neighbouring settlements. In this section, we explore some of the yield calculation we employed in the model.

Vegetables and Fruit

The UK presently imports 60% of its vegetables and 95% of its fruit (Defra 2005). Feeding the area with vegetables is the easy part. Guy Watson of Riverford Farm¹⁷ has stated¹⁸ that 1 acre of ground¹⁹ can produce, organically, sufficient vegetables to fill 30 vegetable boxes around the year (enough to meet most of a household's vegetable needs). Given that the population of Totnes town is 8,416, a total of around 3,500 households, this suggests that around 47.35 ha. would be required, and that for Totnes and District, with its total of around 10,000 households, organic vegetables could be provided for all on around 142 ha. Oral history work conducted by Transition Town Totnes²⁰ suggests that the three urban market gardens that the town used to have were able to produce around 60% of the fresh vegetable requirements of the town, supplemented by that brought in to local markets from nearby farms, and also during World War Two, the nation was able to achieve yields of up to 40 tons per hectare from allotment and back garden vegetable production²¹.

Given that Totnes and District contains 319 ha. of back gardens (ONS 2001), were these all to be adequately fertile, south-facing, unshadowed and accessible (that is, not covered in concrete slabs, gravel or decking), and were they to be in the hands of skilled growers reaching the kinds of yields achieved by World War Two allotment gardeners, they could theoretically produce 13,840 tons of fresh vegetables. Although all of the above would take a great deal of work, clearly supplying vegetables is not an impossibly onerous task, especially to feed a population eating more seasonal produce. Meeting demand for cereals is harder, and for meat, harder again.

Cereals

In 2004, 3237 ha. of land were dedicated to the production of cereals, mostly spring barley (Defra 2004). However, most of this is grown as feed for cattle eating a grain-based diet, an approach which consumes a vast amount of grain. One of this paper's conclusions is that living within our foodshed will require our consuming significantly less meat than at present, which raises the possibility of much more grain being grown for local consumption. If the land currently dedicated to growing cereals were to instead grow for local, human consumption, it would be able to feed around 24,000 people (if they ate little else, and a lot more people if that wheat were part of a balanced diet). Cereals are hard to replace with anything else, but can easily be part of an organic rotation.

In terms of wheat grown for bread production, the damp climate of Devon doesn't make it the ideal place, increasing the susceptibility to moulds and fungal diseases. Also, bread makers tend to prefer wheat with a gluten level above 12, whereas locally grown wheat struggles to get above 8. More research into other grains, such as spelt, is needed.

Meat

As set out above, this scenario requires the consumption of much less meat than is presently consumed. In particular, it requires a move away from grain-fed cattle, moving towards grassfed animals, especially using systems such as foggage²² which require fewer inputs. Conversely, it needs more consumption of chickens and pigs, and their being used as part of integrated, mixed farming systems.

¹⁷ Major organic grower close to Totnes. www.riverford.co.uk.

¹⁸ Personal interview, January 2009.

¹⁹ 40% of a hectare (www.britannica.com/EBchecked/topic/4100/acre)

²⁰ This will be published as part of the Totnes Energy Descent Plan.

²¹ Vijoen, Andre, et al. (2005) *Continuous Productive Urban Landscapes*. Architectural Press, Burlington MA

²² Little is written about the foggage system. Developed (and still flourishing) at Fordhall Farm in Shropshire by the late Arthur Hollins, it is a system of permanent grass-based livestock farming, using a broad diversity of grass species. See Whitefield, P. (2004) *The Earth Care Manual: A Permaculture Handbook for Britain and Other Temperate Countries.* Permanent Publications.

A significant proportion of the protein required, currently supplied by meat, could be provided instead by nut production. The Agroforestry Research Trust, based in Dartington, has been researching nut varieties and their potential productivity in a Devon context, and their research suggests that hybrid walnut and sweet chestnut varieties could produce, after 15 years, 1 ton of walnuts per acre, roughly equivalent to the organic production of wheat. This agroforestry approach carries the advantage that it can be worked in around current farming without requiring an overnight change in conventional farming practices, although it is an element that requires a longer lead-in time than other approaches. Furthermore, one ton of walnuts is estimated to yield 60% of its weight in edible oil (Crawford 1996).

Alcohol

There are no figures for the amount of land required to provide alcoholic drinks for Totnes and its surroundings, but Sharpham vineyard has calculated that its current level of production, were it to be focused purely on local markets, would provide 1 bottle of Sharpham wine per month for each of the 22,000 people within Totnes and District. Traditionally, the area drank more cider and beer. Many of the cider orchards have now been lost, and even when they existed, the area was still a net importer of apples (from Brittany) for cider production. Beer should be easier; 1 ton of hops and 100 tons of barley produces around 800,000 pints of beer. At present, however, little or no hops are grown in the area.

Dairy (milk and cheese)

Fairlie's Livestock Permaculture model (see above) suggests that meeting a national, per capita demand for 568g per person of milk (slightly over a pint) per day, which is sufficient for milk and dairy products, requires 2,825,000 ha of arable land and 1,765,000 ha of permanent pasture nationally. This figure is for grass-fed, organic cows, which includes calves and heifers, so there would also be the potential to produce some beef from this. Scaled to a Totnes and District population of 23,914, this requires 1072 ha of arable land and 669ha of permanent pasture, making a total of 1741ha of land required for dairy production, which is about 1/13th ha. per person. Devon has, of course, long been a milk-exporting part of the country.

Little remains of the infrastructure of local dairy processing that was once a feature of life in the area. Gone is most of the network of local creameries, local bottling plants and the idea that milk produced locally is consumed locally. Exceptions are a biodynamic farm near Totnes which sells unpasteurised milk directly into the town, and Riverford Organic Farm, who produce a range of organic dairy produce, sold within Totnes and District but also further afield. Riverford's dairy has a throughput of 2,287,680 pints of milk per year, which equates to 96 pints per person per year, around one guarter of the area's demand. The recent closure of the Dairy Crest milk processing plant in Totnes has led to a further demise of the capacity of the area to supply its own dairy needs. One interesting observation²³ from Riverford is that its processing of the milk into skimmed and non-skimmed milks, yoghurt, cream and butter creates far more jobs than the actual milk production, emphasising the benefits to the local economy of more localised milk processing. Riverford state that their milk processing facility is currently only working at half its potential capacity²⁴, so were more organic milk to be produced, they would be able to supply more than half of Totnes and District's needs.

Timber for fuel

At present, only 585 ha. are dedicated to woodland in the Totnes and District area (Defra 2004). The woodland owned by the Dartington Hall Trust, if sustainably managed, is estimated to produce insufficient firewood even for the Dartington Estate's proposed woodchip boilers, and the same is the case for the Sharpham Estate. The Forestry Commission (1988) estimate that yields from well designed coppice can range from 2 tons per hectare for most varieties (i.e. oak, alder, sweet chestnut) and up to 6 tons for poplar and willow. We have therefore taken an average of 3 tons per hectare for this paper. We do note, however, the probability that the impacts of climate change may well include increasing risks of pest or disease outbreaks and of fire, although for some species, yields may turn out to be higher, and plantings will need to take this into consideration.

The average house, retrofitted and with an efficient woodstove and solar thermal panels, using wood for central heating and backed up by solar panels for hot water, would require around 7 tons of dried timber per year. Totnes and District contains around 10,000 households, which at 7 tons of dried firewood per household, would need around 70,000 tons of firewood. At an output of 3 tons of firewood per hectare,

²³ From personal communication with John Watson, founder of Riverford Farm, 24th June 2009.

²⁴ Ibid.

meeting this demand would require 23,3000 ha. of well managed coppice woods, of which around 22,750 would need to be newly planted. Unfortunately, Totnes and District only contains 23,443 ha. of land in total. There is clearly a major role for energy conservation, other technologies such as heat pumps, and also for anaerobic digestion (which could also play a role in cycling fertility). The answer to the question 'Can Totnes Heat Itself?' appears to be a resounding 'no'. We have also been unable to establish figures for the potential timber output from the management of hedgerows, which may make a significant contribution in more rural areas.

10. Maintaining fertility

Currently, most conventional agriculture depends on imported fertility, usually nitrogen fertilisers made from natural gas as well as phosphorous and potassium. This is unsustainable in many ways, most notably in the precarious nature and affordability of the UK's natural gas supplies (see Figure 11, below).

The provision of fertility is one of the principal limiting factors in UK agriculture. Well-designed farming systems are able to provide for their own fertility, through a combination of good waste management and return of fertility to the soil, as well as well-managed rotations of pasture and arable. Land under pasture will accumulate nitrogen, potassium and potash, and will deplete them if grazed year on year. The balance, in the Totnes and District land base, of arable and temporary grassland is ideal for the area to be able to provide for its fertility without the need for external inputs. This can be speeded up with the addition of clover to the temporary grass leys. The area at the moment has about 5 ha. of grass for every 2-3 ha. of arable land, which is the ideal proportion.

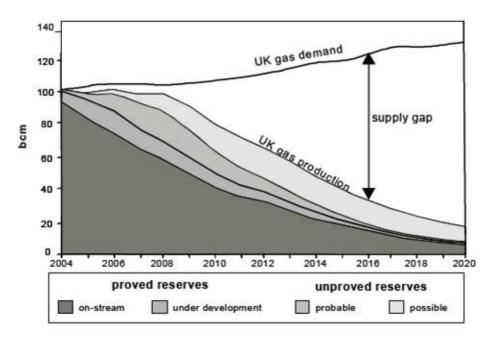


Figure 12: The forecasts for UK natural gas production to 2020, showing a precipitous decline over the next seven years. Source: Parliamentary Office of Science and Technology (2004)

The 'bringing home' of food production will also require a reduced dependency on imported fertility. This will require a fresh look at how the area treats its human waste, as human waste contains , per person, nitrogen and phosphorous equivalent to that which agriculture requires to produce its food. Systems for safely and hygienically collecting and utilising human urine as a replacement for nitrogen fertilisers exist in other European countries, and systems for the safe composting of human waste have also been developed²⁵.

²⁵ For one example of this from Sweden, see Schonning, C. (2001) *Urine Diversion: hygienic risks and microbial guidelines.* www.who.int/water_sanitation_health/wastewater/urineguidelines.pdf.

11. Other questions and challenges

The move from Totnes and District being merely one consumer in a vast and profoundly unsustainable globalised food system towards being a more self-reliant and resilient local 'foodshed' is a vast undertaking. Nonetheless, given the impending, or possibly already historic, peak in world oil production and the need to reduce emissions from agriculture by 80% over the next 40 years, this is a shift which is inevitable, and the sooner it is embarked upon, the greater chance it has of success²⁶.

This research is in its early stages, but it may be useful at this point to identify some of the challenges and issues that have emerged thus far;

- An unknown percentage of the land that would be needed for this kind of approach is low-lying and at risk from flooding and other climatic and meteorological impacts that will arise from climate change. Furthermore, the Livestock Permaculture model itself is based on our understanding of our current temperate agriculture's system; how applicable this will be in a couple of decades time is moot. More research is needed on this and on the amount of land it might remove from food production, or the changes in land use it might necessitate.
- Many of the datasets required to do this research more fully, and on a national scale, are not in the public arena and are hugely expensive to obtain. These include one set which allows a calculation to be made of the exact amount of land currently utilised by back gardens in any given settlement. Accessing the appropriate data sets will allow this work to be much more thorough.
- No exact data are included here with regards to the amount of fish that could be included in such an approach. The proximity of Totnes and District to fishing ports such as Brixham offers the possibility of significant input of protein, although at the moment most of that fish goes to markets elsewhere.
- This paper has explored the supply side of such an approach. The equally difficult aspect is that of creating the demand for locally grown produce, in the age of supermarkets and convenience foods. Although some models exist²⁷, the generation of sufficient demand to support such a transition presents major challenges in the current economic paradigm.
- A calculation is needed for the potential generation of energy from anaerobic digestion, utilising slurry and other farm wastes, as well as waste food, and their ability to provide space heating, thereby reducing the demand for firewood, shown above to be potentially insatiable if viewed as the only source of space heating.
- Much of the land in the area being looked at here is hilly, unsuited for grain production. Exploration of new ways of using such land productively will be needed.
- Can this land use model be expanded to include other essentials like building materials, and medicines?
- The thorny issue of population needs to be explored, both the question of whether there are too many people in the area, and also in terms of the fact that Devon County Council states that in 2009, one in five households are pensioners living alone. Also of concern is the current average age of the Devon farmer, raising the important question of who will actually do the work required by this approach to feeding the area.
- Another challenge revolves around issues of nature conservation. The expansion of food production requires us to reassess current concepts of nature conservation, in which food production and habitat protection are often viewed as being mutually exclusive (as indeed with energy and chemical intensive agriculture they often are).
- Another challenge lies with the planning system, and the tensions that will arise as more people need to live in agricultural areas.
- The area of reskilling is also vital. The huge majority of people no longer have any experience or knowledge of food growing on any kind of scale, and farming as a profession has also become

²⁶ A point made most cogently in Hirsch, R.L.Bezdek, R, Wendling, R. (2005) *Peaking of World Oil Production: impacts, mitigatation and risk management.* US Department of Energy. Retrieved from www.netl.doe.gov/publications/others/pdf/Oil Peaking NETL.pdf

 ²⁷ For one summary of some of the potential models, see Hopkins, R. (2000) The Food Producing
Neighbourhood. In Barton, H. (ed) (2000) Sustainable Communities: the potential for eco neighbourhoods.
Earthscan Books (2000)

deskilled over the last 40 years. The training question is key; who is to be trained, where, and what will they be taught?

• One of the key challenges the authors of this paper have faced has been the data available for yields from different land uses. Data exists for yields from dairy and arable production, but little exists for more mixed, integrated approaches such as agroforestry. More data on this is urgently needed.

12. Getting from Here to There: the nuts and bolts of the Transition

It is, of course, not possible to implement such a change overnight. It would require an unprecedented collaboration and shared sense of urgency and purpose, akin to that seen in 1939, when the amount of land under cultivation increased from 12.9 million ha. in 1939 to 19.8 million by the end of the war. Food production during that period had risen 91%, and the UK was able to feed itself for approximately 160 days a year, rather than the 120 days it had been in 1939 (Gardiner 2004). There was also, of course, the famous 'Dig For Victory' campaign, which led to a significant proportion of the nation's diet coming from back gardens and allotments. One of the challenges facing us today is how to design the business models required to bring this about in such a way to make them financially viable in the current economic situation, which is very different from that in which they will need to function in 20 years' time. Models which offer potential for being integrated into existing farming enterprises will be vital.

Part of making such an approach possible will be the implementation of new models for getting food to people. These will include (but not be limited to) Community Supported Agriculture, consumer/farmer co-ops, farmers' markets, local procurement, local processing, local investment mechanisms and many more. There will also need to be a huge programme of reskilling, given the small number of people with broadscale food growing skills. Engagement will need to be deep and cross-sectoral. The Transition movement is one of many that are looking at the practicalities of rebuilding local economies, and this paper is an indication of the scale of its thinking. How the various models and approaches might fit together is a key part of the thinking that Transition initiatives do, and this paper identifies the need for a national-scale version of the research that underpins this paper, as part of a food plan for the UK.

Conclusions

This paper has offered a very rough, broad-brush attempt at addressing the question "Can Totnes and District feed itself?" Utilising GIS mapping and the datasets that are currently accessible, it has explored the current land classes and how farmland is currently used, and then, using Simon Fairlie's 'Livestock Permaculture' model, has tried to assess whether or not Totnes and District could actually feed itself. Even if we were to assume roughly stable climate conditions, the answer is that yes, it could, but only if:

- it lived in isolation from its neighbouring major conurbations of Plymouth and Torbay; when these settlements are factored in, it becomes far more difficult;
- Far far more people lived on, and worked, the land; and
- We ate a very different diet from the one we consume today.

Those current eating habits, current levels of meat consumption, as well as the long supply chain, just-in-time distribution models on which the food system is based, are all key factors in the inability of the area to meet its food needs. The approach explored here has looked at an alternative to the current paradigm, arguing that interests of sustainability, resilience, health and nutrition and long-term economic stability are best served by a move, through a well designed and integrated approach, towards the area meeting its food needs as close to home as is practicably possible.

It raises the question as to whether, in times of increasing unemployment and economic contraction, the 'outsourcing' of food to whoever can produce it cheapest in the world is an economic own goal. It could be that the relocalisation of the food economy would have huge benefits to the local economy, creating a wide range of jobs. Although the mechanisms and structures needed to make this possible are, in some cases, still at a very early stage of evolution, this paper contends that they are possible and indeed are urgently needed.

This paper has taken an approach which assumes forms of agricultural land use are separate and unintegrated, so that dairy farming happens in one place, forestry in another, and fruit growing some else again. One of the areas for future research that emerges from this paper is the need for more hard data about integrated systems, well designed forms of land use which integrate the production of fuel, medicine, freshwater fish, fruit, vegetables, herbs and so on. One such a model exists in agroforestry, and one of the primary research centres into this, the Agroforestry Research Trust²⁸ is based just outside Totnes. A more widespread adoption of this model could prove a key element in the UK's ability not only to feed itself, but to fuel, warm and heal itself too. Ultimately it could turn out that Totnes and District can feed itself, and could be healthier, wealthier and wiser for having done so.

References

Anderson, K. & Bows, A. (2009) Reframing Climate Change: How recent emission trends & the latest science change the debate. Tyndall Centre for Climate Change Research. Cabinet Office (2008) Food: an analysis of the issues. The Strategy Unit. Revision D. August 2008. Retrieved from www.cabinetoffice.gov.uk/media/cabinetoffice/strategy/assets/food/food analysis.pdf Cabinet Office (2009) UK Resilience Homepage. Retrieved from www.cabinetoffice.gov.uk/ukresilience.aspx Crawford, M. (1996) Walnuts: their production and culture. Agroforestry Research Trust. DCLG (2005) General Land Use Database, 2005 – LSOA level. Defra (2004) June Agricultural Survey Data 2004 - MSOA level. Defra (2005) The Validity of Food Miles as an indicator of Sustainable Development, July 2005 DEMOS (2009) Resilient Nation. Retrieved from www.demos.co.uk/files/Resilient Nation - web-1.pdf?1242207746 Devon County Council (2006) Devon Town Baseline Profile. Retrieved from www.devon.gov.uk/totnesbaselineprofile.pdf Devon PCT (2008) Family Health Services Authority (FHSA) population estimates: South Hams parishes 2008. Available [online] at www.devon.gov.uk/index/councildemocracy/improving_our_services/facts_figures_and_statistics/facts_and_f igures/thepeople/peopleestandproj/peoplepopestimates/peoplepopulationestandproestimatestotnes.htm. Accessed on 28/05/2009. Economist, The. (2009) Briefing: The outlook for the oil price. Boom and Bust. The Economist May 23rd 2009 pp76-78. Fairlie, S. (2007) Can Britain feed itself? The Land 4 (Winter 2007-08) Fleming, D. (2006) The Lean Economy: a survivor's guide to a future that works. Unpublished manuscript. Draft dated 27th July 2006. Forestry Commission (1988) Farm Woodland Planning. Forestry Commission Bulletin 80. London, HMSO. Forestry Commission of Scotland (2008) Research Note: Impacts of climate change on forestry in Scotland – a synopsis of spatial modelling research. Retrieved from www.forestry.gov.uk/pdf/fcrn101.pdf/\$FILE/fcrn101.pdf Gardiner, J. (2004) Wartime Britain 1939-1945. Headline Book Publishing. Getz, A. (1991) Urban foodsheds. The Permaculture Activist 24 (October): 26-27. Giampietro, M. and Pimentel, D. (1994) The Tightening Conflict: population, energy use, and the ecology of agriculture. www.dieoff.org Hedden, W.P. (1929) How Great Cities Are Fed. Boston: D.C. Heath and Co. [Watersheds, Milksheds, and Foodsheds chapter] [later: Journal of Business of the University of Chicago (Apr. 2, 1930) Joseph G. Knapp vol. 3, no. 2, p. 263: Watersheds, Milksheds, and Foodsheds] Heinberg, R. & Bomford, M. (2009) The Food and Farming Transition: towards a post carbon food system. Post Carbon Institute. www.postcarbon.org/files/PCI-food-and-farming-transition.pdf Hopkins, R. (2008) The Transition Handbook: from oil dependency to local resilience. Green Books, Dartington, Totnes. Hoyos, C. (2009) Total says oil output is near its peak. Financial Times [online]. Retrieved from: www.ft.com/cms/s/0/1df0bc9c-fbc7-11dd-bcad-000077b07658.html Kloppenburg, J.; Hendrickson, J. and Stevenson, G.W. (1996) Coming in to the foodshed. Agriculture and

Human Values 13(3) (1 June 1996), pp. 33-42.

Mellanby, K. (1975) Can Britain feed itself? London: Merlin Press

Miranowski, J. (2004) *Energy consumption in U.S. agriculture* (presented at USDA/Farm Foundation "Agriculture as a Producer and Consumer of Energy" conference, Arlington, Virginia, 24-25 June 2004)

²⁸ www.agroforestry.co.uk

Natural England (2002) Agricultural Land Classification Provisional,

www.magic.gov.uk/datadoc/objecttypegb.asp?geoid=4

Natural England (2008) *Ancient Woodland England* www.magic.gov.uk/datadoc/objecttypegb.asp?geoid=60 Oil Drum, The (2009) *World Oil Production Forecast - Update May 2009.* May 19th 2009. Retrieved from www.theoildrum.com/node/5395

ONS (2001) GLUD

Parliamentary Office of Science and Technology (2004) *The Future of UK Gas Supplies*. Postnote. October 2004. No. 230. Retrieved from www.parliament.uk/documents/upload/POSTpn230.pdf

Peters, C.J.; Bills, N.L.; Wilkins, J.L. And Frick, G.W. (2008) *Foodshed analysis and its relevance to sustainability*. Renewable Agriculture and Food Systems 23(4).

Rubin, J. (2009) Why Your World is About to Get a Whole Lot Smaller: What the Price of Oil Means for the Way We Live. Virgin Books.

Walker, B. And Salt, D. (2006) *Resilience Thinking: Sustaining Ecosystems and People in a Changing World.* Washington: Island Press